Appendix C Agency and Elected Official Correspondence

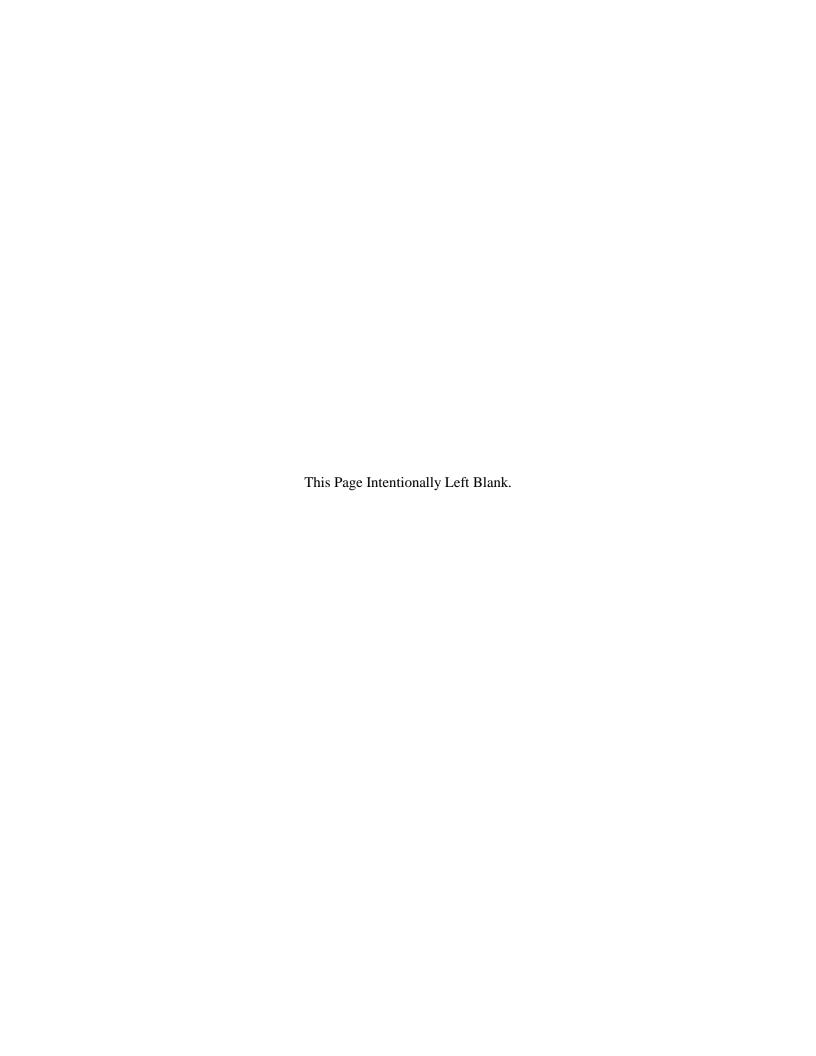
- 1. To Senator Judith Won Pat; From Mr. David Bice (March 26, 2007)
- 2. To Mr. David Bice; From Mr. Fuestsan Famalao'an (March 26, 2007)
- 3. To Governor Camacho; From: Mr. David Bice (March 29, 2007)
- 4. To Brigadier General Douglas Owens; From Governor Felix Camacho (October 5, 2007)
- 5. To Mr. Leighton Wong; From Mr. Reid Nelson (May 16, 2007)
- 6. To Honorable Donald Winter; From Mr. John Fowler (May 16, 2007)
- 7. To Mr. Don Klima; From Mr. Leighton Wong (April 6, 2007)
- 8. To Ms. Lynda Aguon; From Mr. Leighton Wong (April 4, 2007)
- 9. To Mr. Leighton Wong; From Ms. Lynda Aguon (May 17, 2007)
- 10. To Mr. David Bice; From Mr. Ryutaro Matsumoto (March 28, 2008)
- 11. To Mr. David Manning; From Captain P.S. Lynch (July 24, 2009)
- 12. To Mayor Gumataotao; From Captain Galbreaith (March 3, 2010)
- 13. To Mr. Brian Turner NTHP; From Mr. David Bice JGPO (January 22, 2010)
- 14. To Lt. Douglas Miller USCG; From Ms. Richelle Takara (May 11, 2010)
- 15. To Ms. Richelle Takara; From Lt. Douglas Miller USCG (June 14, 2010)



Appendix C – Agency and Elected Official Correspondence



Appendix C - To Senator Judith Won Pat; From Mr. David Bice (March 26, 2007)





DEPARTMENT OF THE NAVY

OFFICE OF THE ASSISTANT SECRETARY (INSTALLATIONS AND ENVIRONMENT) 1000 NAVY PENTAGON WASHINGTON, D.C. 20350-1000

March 26, 2007

Senator Judith T. Won Pat Payless Corporate Office Bldg. Ste 102 116 Chalan Santo Papa Hagatna, Guam 96910

Dear Senator Won Pat:

Thank you for your letter of 26 March regarding the public scoping meetings. The scoping meetings are intended to give the public the opportunity to comment on the proposed military activities so we can better define the scope of the issues to be analyzed in the Environmental Impact Statement (EIS). There will be opportunities for the public to address their concerns with the appropriate subject-matter experts in different forums during each session. Our goal is to acquire verbal and written comments that will help define the scope of the environmental analysis. The purpose of each session is to receive information.

The National Environmental Policy Act, which mandates environmental analysis for federally funded projects is essentially a law of disclosure. It ensures that agencies provide decision makers with well-thought-out societal gains and losses that could result with each decision. Public comments and inputs to the scoping process are important because it helps us collect information and identify concerns and issues prior to conducting the actual analysis. We anticipate the environmental analysis to take approximately three years to complete. The analysis will look at all viable alternatives and will be used as a decision tool for the proposed military activities on Guam.

The process involves the participation of many, including several Federal Agencies and Departments, the Government of Guam and agencies, the Government of the Commonwealth of Northern Mariana Islands and agencies, the public, and other interested parties. Copies of the Draft Environmental Impact Statement will be available for public review and comment. No decision will be made to implement any alternative until after the EIS process is complete, and the Record of Decision is signed by the Assistant Secretary of the Navy (Installations and Environment).

The demographic information that you requested for the relocating Marines and their families is as follows:

	Total	Married	Percent Married
General Officer	4	4	100
Field Grade	247	221	89.4
Company Grade	629	398	63.25
Junior Enlisted	3350	1266	37.8
Non-Commissioned Officer	3563	2515	70.58
Senior Enlisted	207	184	88.9


Thank you again for your involvement in this process. I look forward to seeing you again.

Sincerely,

David F. Bice
Executive Director

Joint Guam Program Office

Appendix C - To Mr. David Bice; From Mr. Fuestsan Famalao'an (March 26, 2007)



Fuestsan Famalao'an P.O. Box 7932 Tamuning, Guam 96931

March 26, 2007

Mr. David F. Bice, Executive Director Joint Guam Program Office, Office of the Assistant Secretary of the Navy Installations & Environment 2221 S. Clark Street, Suite 9000 Arlington, Virginia 22202

Dear Mr. Bice:

This is a formal letter of appreciation for the time given to us when we met with you recently. At that meeting, we spent substantial time sharing with you the concerns that we feel are critical considerations for girls and women in the plan for the increased militarization on Guam. The areas of education, economic development, housing, health care, human services and political status were paramount in this discussion. You were very engaging in this session and we appreciate your openness as you listened and spoke about the position of the military and the U.S. Government at this point.

You mentioned the plans for a hearing that we understood then, would be an opportunity for your office to reveal its plans for the transfer of some 8,000 marines, their families and support staff to Guam. We believed that the hearing would include time for local residents to provide verbal and written testimony on what they perceived to be their concerns. At one point in the meeting, we recall you stating that the hearing would result in the gathering of information that would lead to environmental impact studies on land and ocean resources, noise pollution, and socio-cultural-economic and educational issues. Upon completion of these studies, the U.S. government would then make its final determination as to the movement of the marines to Guam which you indicated is not yet final.

We write you now to seek clarification on the decision making process to come to a final determination that Guam will be the site for the transfer of the marines here. We would also appreciate that you assist us in gaining clarity on the purpose, scope, structure and format for the hearings scheduled for April 3rd on Guam. Can you also include the Profile of the Marines, their families and support staff that you assured us of receiving?

We await your expeditious response and we look forward to testifying at the April 3rd hearing.

With best regards,

Judith WonPat

Lou Leon Guerrero

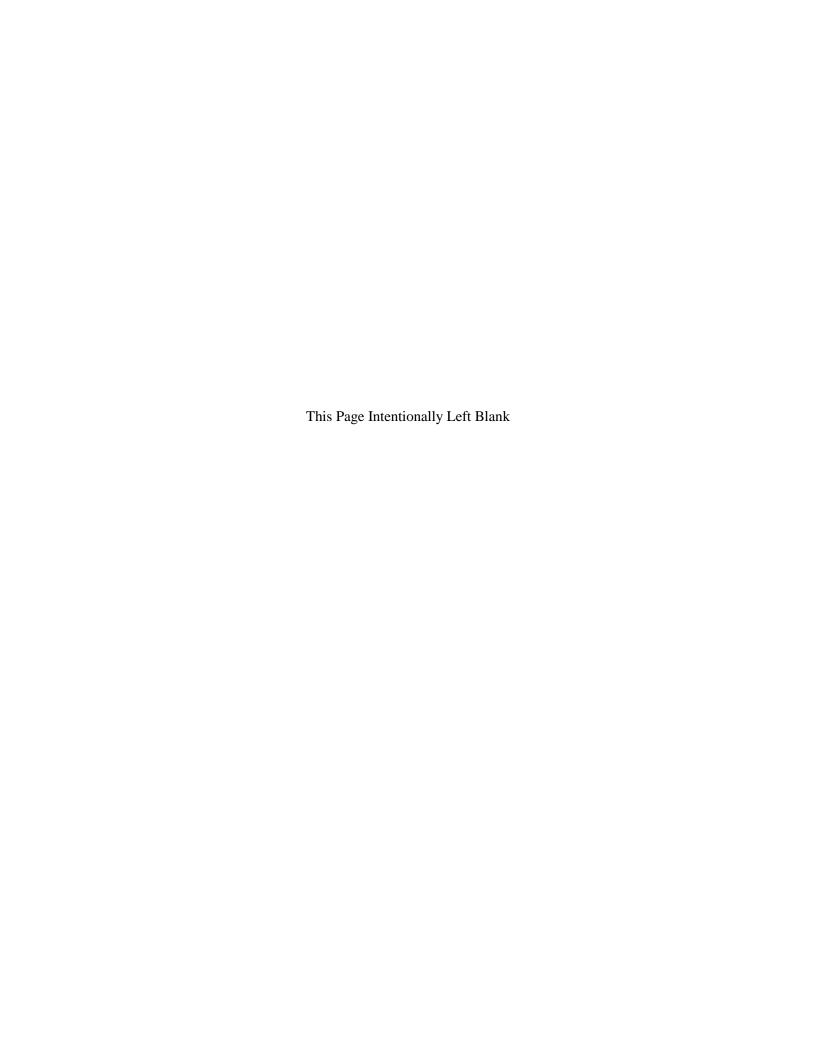
Hope A. Cristobal

Sarah M. Thomas-Nededog


Vivian L. Dames

Lisa Cipollone

Therese M. Terlaje



Appendix C - To Governor Camacho; From: Mr. David Bice (March 29, 2007)





DEPARTMENT OF THE NAVY

OFFICE OF THE ASSISTANT SECRETARY (INSTALLATIONS AND ENVIRONMENT) 1000 NAVY PENTAGON WASHINGTON, D.C. 20350-1000

March 29, 2007

Governor Felix P. Camacho P.O. Box 2950 Hagatna, Guam 96932


Dear Governor Camacho:

Thank you for your letter requesting we provide additional opportunity for public comment to the NEPA process. We will certainly support your request. I have asked Captain Lee to coordinate with your office on a suitable date and location. We will provide all necessary support and assistance. Thank you again for your very public support to our Guam military enhancement initiatives and for your continued support to our military men and women and their families.

Sincerely,

David. F. Bice Executive Director

Joint Guam Program Office





Office of the Governor of Guam

P.O. Box 2950 Hagåtña, Guam 96932
TEL: (671) 472-8931 • FAX: (671) 477-4826 • EMAIL: governor@mail.gov.gu

Felix P. Camacho Governor

Michael W. Cruz, M.D. Lieutenant Governor

> Mr. David Bice, Executive Director Joint Guam Program Office Department of the Navy 1000 Navy Pentagon Washington, DC 20350-1000

Dear Mr. Bice:

Hafa Adai! I hope all is well in Washington, and I look forward to seeing you here next week.

A preliminary meeting with Acting Director of the Joint Guam Program Office Forward, Captain Robert Lee, III, and Defense Coordinating Officer Roy Tsutsui to educate our Civilian Military Task Force and the media on the Environmental Impact Statement/Overseas Environmental Impact Statement processes and set expectations for the April 3, 2007 scoping meeting was just held and well attended. Thank you for continuing to work with us in this partnership.


As you know, this military project is so expansive and critical to our island's future and every opportunity to hear from the people of Guam is noteworthy.

Although the scoping meeting next week will take place as planned, I'd like to humbly request we have a subsequent meeting (or additional meetings as necessary) to give everyone a chance to provide input. May I suggest the week of April 16, 2007 in a community-based venue which we can host as a commitment to our ongoing collaboration.

I sincerely appreciate your confirming your agreement for additional meetings as necessary, and I look forward to your reply.

Sinseru yan Magahet,

FELIX P. CAMACHO I Maga' Lahen Guahan Governor of Guam



Appendix C – To Brigadier General Douglas Owens; From Governor Felix Camacho (October 5, 2007)



G U A M

Office of the Governor of Guam

P.O. Box 2950 Hagātňa, Guam 96932 TEL: (671) 472-8931 • FAX: (671) 477-4826 • EMAH.: governor@mail.gov.gu CCE MOCI

Felix P. Camacho Governor

Michael W. Cruz, M.D.

FWD MSG/CC/CES_

Brigadier General Douglas H. Owens Commander 36th Air Wing Andersen Air Force Base Unit 14003 APO AP 96543-4003

Dear Brigadier General Owens:

Hafa Adai! The Marbo Base Command "B" at Andersen Air Force Base in Yigo, Guam was set aside by the U.S. Air Force and transferred to the U.S. Department of Education (US DOE) on October 23, 1992 to be used for the educational needs of the people of Guam.

While the Guam Public School System's 10 Year Facilities Master Plans call for a high school to be built in Northern Guam on the Marbo Base Command Site, there are clearly numerous challenges that make it difficult to comply with the terms of the agreement entered into with the Government of Guam and the U.S. Department of Education Federal Real Property Assistance Program Office about 15 years ago.

In December, 2005, Guain Education Financing Foundation (GEFF) won an RFP to design, build, finance and maintain a new school on the approximately 80-acre Marbo Base Command "B" site and planned to proceed with the project after completing the financial closing of 4 other new schools in October 2006. In November 2006, I received a letter from US DOE specifying closing requirements for the Marbo project and asserting that US DOE had a right of reversion on the Marbo property if it was used for anything other than educational purposes. Due to the fact that water wells had been installed on this site during a previous administration, there exists an obvious conflict with the US DOE requirements and potential cause for execution of the reversion in the future.

I remain committed to building a school in Northern Guam. And as I have committed to the U.S. Department of Education to facilitate the construction of a school facility at the Marbo Site that conforms to all federal and local requirements, I believe it is in the best interests of the people of Guam to look at alternatives to make this project a reality.

I humbly ask for your support to allow the Government of Guam to secure 60 acres of land south of the designated Marbo Base Command "B" location, near Ysengsong Road and fronting Route One at Marine Corps Drive. The area has been determined by local government planners and federal government attorneys familiar with the Marbo Site Project as an ideal site to construct a Northern Guam school in an area closer to the population center of Dededo, Guam.

The Marbo site is central to the Andersen Air Force Base South Housing Area and also directly over the water lens that supplies northern military bases. The Air Force has identified two potential alternative school sites on Andy South that are isolated from the other land at Andy South. In addition these sites are more suitable for schools because of their more favorable development characteristics and access to Marine Corps Drive.

All power, water and waste water infrastructure is positioned much closer to this area versus the construction of such facilities at the Marbo "B" site which I believe would be significantly more economical for all phases of a project at this alternate site.

This option also includes the partnering with the Department of Defense Education Activity to fund portions of this school project as the area has been identified to be used by the U.S. Marine Corps as part of the "U.S.-Japan Alliance: Transformation and Realignment for the Future" approved by the U.S.-Japan Security Consultative Committee in 2005. We expect the upwards of 8,000 Marines would look to a school in the Marbo Area to address the education needs of the dependants that would accompany them to Guam over the next couple of years.

I also understand that the deeding of any new site could be included in the Defense Authorization. Act so in order to allow us to proceed promptly with this needed school, time is of the essence.

I appreciate very much the willingness of the Air Force to work with the Government of Guam to improve education.

Sinseru yan Magåhet,

FELIX P. CAMACHO


I Maga'Låhen Guåhan


Governor of Guam

CC: Admiral William French-Commander, U.S. Naval Forces Marianas
David Bice-Executive Director, Joint Guam Program Office

Barbara Shawyer-Federal Real Property Assistance Program, U.S. Department of Education

Appendix C - To Mr. Leighton Wong; From Mr. Reid Nelson (May 16, 2007)





May 16, 2007

Leighton G. M. Wong Business Line Manager Environmental Naval Facilities Engineering Command, Pacific 258 Makalapa Dr., Ste. 100 Pearl Harbor, HI 96860-3134

Ref: Notification of Adverse Effect for Guam Build-Up Project, Mariana Islands

Dear Mr. Wong:

The Advisory Council on Historic Preservation (ACHP) recently received your notification of adverse effect regarding the proposed "Guam Build-Up" project within the Mariana Islands. In accordance with 36 CFR § 800.6(a)(1) of the regulations, "Protection of Historic Properties" (36 CFR Part 800), implementing Section 106 of the National Historic Preservation Act, we have concluded that Appendix A, *Criteria for Council Involvement in Reviewing Individual Section 106 Cases*, of the regulations is met. Specifically, we believe the proposed undertaking may have the potential to present important questions of policy or interpretation.


We have provided written notification, copy enclosed, of the ACHP's decision to enter the consultation on this project to Mr. Donald C. Winter, Secretary of the Navy, as required by 36 CFR § 800.6(a)(1)(iii). We look forward to consulting with the Navy, the Guam State Historic Preservation Officer, and other consulting parties. Should you have any questions or wish to discuss this matter further, please contact Kelly Yasaitis Fanizzo at 202-606-8583, or by EMAIL at kfanizzo@achp.gov.

Sincerely,


Reid Nelson Assistant Director

Federal Property Management Section Office of Federal Agency Programs

Enclosure



Appendix C - To Honorable Donald Winter; From Mr. John Fowler (May 16, 2007)



John L. Nau, III Chairman

Susan S. Barnes Vice Chairman

John M. Fowler Executive Director



May 16, 2007

Honorable Donald C. Winter Secretary 1000 Navy Pentagon Washington, DC 20350-1000

Dear Secretary Winter:

In response to a notification by the United States Navy, Naval Facilities Engineering Command, Pacific, we wish to inform you that the Advisory Council on Historic Preservation (ACHP) will participate in the consultation to resolve adverse effects for the proposed "Guam Build-Up" project within the Mariana Islands. Under Section 106 of the National Historic Preservation Act and the ACHP's implementing regulations, "Protection of Historic Properties" (36 CFR Part 800), the Navy is required to provide the ACHP a reasonable opportunity to comment and to consult with the Guam State Historic Preservation Officer and other consulting parties to develop and evaluate alternatives or modifications to its undertaking that could avoid, minimize and/or mitigate potential adverse effects on historic properties. Our decision to participate in this consultation was made based on Appendix A to Part 800, "Criteria for Council Involvement in Reviewing Individual Section 106 Cases," and our understanding that the proposed undertaking may have the potential to present important questions of policy or interpretation.


As head of the Department of the Navy, we are required by 36 CFR § 800.6(a)(1)(iii) to provide you with this notice. We have also notified Mr. Leighton G. M. Wong, Business Line Manager, Naval Facilities Engineering Command, Pacific. At this time, we are requesting no further action from your office.

We look forward to working with the Navy and other parties in this consultation.


Sincerely,

John M. Fowler
Executive Director

Enclosure



Appendix C - To Mr. Don Klima; From Mr. Leighton Wong (April 6, 2007)





DEPARTMENT OF THE NAVY

NAVAL FACILITIES ENGINEERING COMMAND, PACIFIC 258 MAKALAPA DR., STE. 100 PEARL HARBOR, HAWAII 96860-3134

> 5750.5 Ser EV2/ 336 0 6 APR 2007

CERTIFIED MAIL RETURN RECEIPT REQUESTED

Mr. Don Klima Director, Office of the Federal Agency Programs Advisory Council on Historic Preservation 1100 Pennsylvania Avenue, NW, Suite 803 Old Post Office Building Washington, DC 20004

Dear Mr. Klima:

SUBJECT: GUAM BUILD-UP PROJECT

In accordance with 36 CFR §800.6(a)(1), the Navy is notifying the Advisory Council on Historic Preservation (ACHP) of the adverse effect finding regarding the proposed "Guam Build-Up" project within the Mariana Islands.

We would like to invite the ACHP to participate in the Section 106 consultation as the proposed project may have an adverse effect upon the historic resources within the area of potential effect. Enclosed is the consultation letter sent to the Guam (State) Historic Preservation Officer that provides the supporting documentation as required by 36 CFR §800.11, see enclosure (1). Please advise us if the ACHP will participate in the consultation.

Should you have any questions, they may be directed to Dr. Eric West, Supervisory Archaeologist, of our Environmental Planning Product Line at (808) 472-1415 or by E-Mail at eric.west@navv.mil.

Sincerely.


LEIGHTON G. M. WONG Business Line Manager

Environmental

Enclosure: Supporting Documentation



Appendix C - To Ms. Lynda Aguon; From Mr. Leighton Wong (April 4, 2007)





NAVAL FACILITIES ENGINEERING COMMAND, PACIFIC 258 MAKALAPA DR., STE. 100 PEARL HARBOR, HAWAII 96860-3134

> 5750.5 314 Ser EV2/31.4 0 4 APR 2007

CERTIFIED MAIL RETURN RECEIPT REQUESTED

Ms. Lynda B. Aguon Guam Historic Preservation Officer Historic Resources Division Department of Parks and Recreation 490 Chalan Palasyo Agana Heights, Guam 96910

Dear Ms. Aguon:

SUBJECT: GUAM BUILD-UP PROJECT

Pursuant to Section 106 of the National Historic Preservation Act, we are requesting your participation in the consultation process for the proposed "Guam Build-Up" project. In accordance with the implementing regulations for Section 106 of the National Historic Preservation Act, we have reviewed the project and determined that it is an undertaking as defined in 36 CFR 800.16(y).

a. Background and Project Description

- (1) The Guam Build-Up project proposes to move elements of the Marine Expeditionary Force from Okinawa to Guam, establish new port facilities for naval vessels to be forward deployed to Guam, create new training areas, and construct various new operations facilities, family/bachelor housing, and other associated infrastructure.
- (2) A Notice of Intent for the Guam Build Up project was recently published in the Federal Register on March 7, 2007 as required by the National Environmental Policy Act of 1969. The NEPA process will be conducted concurrently with Section 106 procedures to facilitate consultation as early as possible in the Section 106 process.

b. Area of Potential Effect

(1) The area of potential effect (APE) on Guam encompasses lands administered by the US Navy and US Air Force in the following installations: Main Base, Ordnance Annex, Barrigada, Naval Hospital, Naval Computer and Telecommunications Station (NCTS) Finegayan, Andersen Air Force Base, and Andersen South, see enclosure (1).

c. Identification of Historic Properties

(1) The size, intensity, and nature of the proposed project will require the Navy to conduct additional archaeological inventory surveys in order to adequately identify all historic properties that may be affected by the undertaking, see enclosure (2). Thus, the Navy is planning to conduct an extensive archaeological survey and testing for areas identified in enclosure (3) as never been surveyed, or inadequately surveyed. Survey and testing work shall be limited to areas identified in enclosure (1) as potential construction or training areas supporting the Guam Build-Up project.

d. Determination of Effect

(1) Based on the information that is currently available and the scope of the proposed undertaking, the Navy has determined that this project may have an adverse effect of the known historic resources within the APE. If you concur with our determination, we will continue our consultation with your office to formulate and evaluate alternatives that could minimize or mitigate the adverse effects on the historic properties. We look forward to working with you and your staff in developing and solidifying these stipulations in a Memorandum of Agreement.

Should you have any questions about this proposed project, please contact Mr. Eric West of our Environmental Planning Product Line at (808) 472-1415.


Sincerely,

LEIGHTON G. M. WONG Business Line Manager Environmental

leton sman

- Enclosures: 1. Map of Area of Potential Effect
 - 2. Scope of Work for Archaeological Survey and Testing
 - Archaeological Assessment Study in Support of the Strategic Forward Basing Initiative, Guam, and the Commonwealth of the Northern Mariana Islands

Appendix C - To Mr. Leighton Wong; From Ms. Lynda Aguon (May 17, 2007)





Department of Parks and Recreation

Dipattamenton Plaset Yan Dibuetsion Government of Guam 490 Chalan Palasyo

Agana Heights, Guam 96910 Director's Office: (671) 475-6296/97; Fax (671)477-0997

Parks Division: (671) 475-6288/89 Guam Historic Resources Division: (671) 475-6294/95/72;

Fax (671) 477-2822

Joseph W. Duenas

Gregory A. Matanane
Deputy Director

In reply refer to: RC2007-0782F

May 17, 2007

Leighton G. M. Wong Business Line Manger Environmental Department of the Navy Naval Facilities Engineering Command, Pacific 258 MAKALAPA DR., STE. 100 Pearl Harbor, Hawaii 96860-3134

Subject:

Section 106 Consultation:

Project: Guam Build Up Project

Dear Mr. Wong:

We have reviewed your Section 106 determination for the Guam Build-Up Project and have the following comments.

We agree that the magnitude of this project will require significant amount of archaeological work. Some of the areas identified in the map that you provided have been surveyed previously, but we also believe that some of them may not have been adequately documented. This can be verified by the archaeologist who will be hired to conduct the survey through review of the available reports of these areas.

We concur with your determination of "Adverse Effect" as well as your determination of the "Area of Potential Effect." A Memorandum of Agreement that will be used as a mechanism to mitigate the adverse effect can be developed based on the Statement of Work that you submitted.

We look forward to meeting with Eric West and Valerie Curtis on June 12, 2007 to discuss this and other issues pertaining to Naval Station, Guam.

If you have questions in the meantime, please call me or Vic April, State Archaeologist at (671) 475-6294/6295/6272 or e-mail addresses at laguon@mail.gov.gu or vicapril@mail.gov.gu.


Sincerely,

Lynda Bordallo Aguon

State Historic Preservation Officer



Appendix C - To Mr. David Bice; From Mr. Ryutaro Matsumoto (March 28, 2008)



Ministry of Defense

5-1 Ichiganahonmura-cho Shinjuku-ku, Tokno 162-8801, Japan

March 28, 2008

Mr. David F. Bice
Executive Director
Joint Guam Program Office

Dear Mr. Bice,

Thank you very much for providing the materials such as "Training range requirements and land use issue" and a sample of "Programmatic Environmental Assessment" dated February 1.

We are sending the current training requirements of JSDF as attached for Environment Impact Statement (EIS) on Guam.

The attached list is the current maximum requirements which are prepared for EIS so that they maybe greatly changed during our study process. Also as to the facilities requirement, this does not commit any facilities development exclusive for JSDF or training participation of JSDF.

Furthermore, please inform us and coordinate on the contents of JSDF related part of EIS or Master Plan beforehand when making an official announcement because it may cause various problems.

Attachment: Training requirements for JSDF on Guam, for Environment Impact Statement

松本隆太郎

Ryutaro MATSUMOTO
Deputy Director General
Bureau of Defense Policy
Ministry of Defense, Japan

2008.3.28 (MOD)

FOR OFFICIAL USE ONLY // SENSITIVE // REL US and JPN

Training requirements for JSDF on Guam, for Environment Impact Statement EISのためのグアムにおける自衛隊の訓練所要

							_				_						_	******		-						•											-															1/6
職者																						,																														
自衛隊の展開時に必要とする米軍施設		airfield 概允據		. •	apron 福代的地震	Gining facility 包製	7	berthing 和出答	金銭 株 は は は は は は は は は は は は は は は は は は		accommodadori	office space 學物	office equipment 轉数形散攝	1000		ammunition storage 解聚學	communication 曲価指数	・・・・・・・・・・・・・・・・・・・・・・・・・・・・・・・・・・・・・		hanger ハンガー					٠														11/			T										7
Contents of training 監察内卧		-Training for warning and surveillance,	prevention of anactas on tanget, and	in the continue and the restriction of the continue and t	Sing suitacesups, soundines, parter	planes, fighters and ground forces in sea	area and airspace surrounding Guam and	on the Guam Tinian and Pagan Islands.	Coming and some conclusive chaff and	(ESIII) Landar, Souch, Souch Cay, Company	INCIDE OF COMMISSION	・グアム配込紙・鉛板及びクアム間・ドー	ドン咽・スセン型において、脳窓層、面ぐ	隔、遍拔橛、野圈橛、落上宋乙名设用一"是", 计一位独加计算	「湯友性命、愛の研究的なあず、ロー・湯友性のでは、これがは、これがは、これがは、これがは、これがは、これがは、これがは、これが	協い名に頼の要約制备の智慧。ファス・ス・ス・ス・イン・ス・ス・イン・オギレー・ポージ・アー・オー・ポージ・アー・オー・ポージ・アー・オー・オー・オー・オー・オー・オー・オー・オー・オー・オー・オー・オー・オー	ľŧ	イン水子が15.5. - Come transportation and den overent	Total designation of the Indian	training total joint operation.	beaching using LCAC, airbone operation,	heliborne.)	4年今頃田による部隊の輸送・展開訓	は、CACを使用してのビーチング、空	帝国下、くこボーン 弥都かもむ)		Training for transportation by JGSDF,	JMSDF and JASDF, landing from sea and	deployment to the operational area for on	the assumption of International Disaster		transportation shins on the Guam, Tinian	and Daman felands (including beaching	and tagen interest the second to the second	Coron Singa	イントのサーコアンペーンイガン風におい	一、「「「「「「「「「「「「「」」」」「「「「「「「」」」「「「「」」」「「「」」「「」」「「」」「「」」「「」」「」「	で、 第二人の は、	るや物、海上からの上陸及び活動地域等	での部隊展開訓練(LCACを使用しての	ビーチングを含む)	Integrated training of EA and EP against	chips aircrace and oround attack and	J. C in hamman can and and airchard	detende in daming sea mes use in present	and the dual island. (months as of	counter measure dispensor has country	聖徳海・寛徳をながアム島を利用した。	となる。なお、なお一切際・存留における	廟子內聯(EV),陶小杤顯(Eb)の彩句題 新,礼和斯代七十七半77年推作	一巻。(女を重ねりこう)、こうのから	
Required Size 児製画機	1	Required	å,		coast of the	Islands		明日の一番と	正対の配加強、こ	第 年 5 身 的 的	<u>.</u>	•		490													Required	ort.	ı	area including	the coast of the	Islands				井田の井川	子成り 作が 前	施、返加海、軍	平台奏的のう				Required	maneuver area		時のからまれ	に対の返回を					
Bace 贈	IV PAL	Guam Island	Tinian Island	Pagan Island	:	Surrounding sea	area and	Airspace			グアム島	申し下く理		ことと同	智漆術 別換																																					
Scale 規模 Accete 74mk	Assets	- !	Recoilless Rifle 無反動商	Machine Gun 被阻的	-		Missile(personnel carried)	世子· · · · · · · · · · · · · · · · · · ·			Missile(middle range) ×4	大· 数中 1年 10米 1億 1年	X 4X 44 103 44 174	Missile(middle range) × 4 = 7411	(1) MAY 0 X YAH	-147/ > 1 作 1 個別義		8fmm Mortar × 6 追擊的	81mm Mortar ×6 坦紫砲		120mm Mortar × 3 1日季地	35mm Anti-Air Gun×2 函射機関砲	Demondal Surface to Air Missile	TOTAL COLUMN TO THE PARTY OF TH	城市地区四部城市	15HSPArtillery ×5 榴彈砲	TK ×8 零曲	1. 1. 1. 1. 1. 1. 1. 1. 1. 1. 1. 1. 1. 1	Light Atmotes venices	軽装甲機動車	Whooled Amored Personnel	Carrier ×3 装翰装甲車		HMV ×3 函極監局	CH-47 ×3 閣派 くこ	二く外田がらいる。	OH-60 ×3 砂圧削い	DD ×4 腐殖額	SS ×1	19年の中ですり、1人で	[SI XI-2 整效图	LCAC ×2-4 I797/3ン位	AOE ×1 描愁稿	弊保害 8-6×1010 080	第日 4 7 7 20 21		Fighter ×8-12 要發戰國衛	AWACS ×1-2 早期警戒監制機	E2C ×2-3 早期警戒機	EO-1 or YS-11×1 中間響係	大学 アンペーラップ	C-120 メーキ 地域を
	Personnel 常見	About 3000	finchiding 1300	aircraft persons)				447 1 0000A	行うつくこのに	くつつのこを引																																										
'- -	超過	-	ume/year p	i ii		+ /ii - × r:		_*	re D	-1																	7 days y 3	time/vear		7日×3回/年			استجير										7 days x 3	time/year	1	十/回 E× II /						
Type of training	門様々 た	Defense of	and			Operations		Мапите	Operations		Air Operations			可國記憶		が上げる	第二作製	にいるを製										Force	deployment	training	10 mm C 4 mm C 4 mm C 1	华安丽亚宫禁		-											Wallare	層子學智禁						
Unit	コニット	1	exercise Conduct	-	105	-	一國代イスト	一・・・・・・・・・・・・・・・・・・・・・・・・・・・・・・・・・・・・・	S H S H S H S H S H S H S H S H S H S H	ě			·	,																																						_

		** AGSDF has no ** AGSDF facility in Guamand would like to utilize. USF's facilities. 「イナムにおいて成上 自稿 解集日本設定を設立する」とは考えておらず、米草 の施設を使用したいと考えている。 The future concept of bilateral exercise with JGSDF and USMC is under coordination between JGSDF will submit them as additional needs within 3 monthis. 今後の日米共同訓練のコンセプトについて、現在 整旦大洋布工製作され関談で関整が実施されて、現在 整旦大洋布工製作されば、当知 付生点に存らば、当知 的なニーズを提出する必要任	2/6
•		dring facility 倫整 office space 傳發所 office equipment 學務所設備 storage 周線原 ammunition storage 四線原 maintenance facility 饱油的设置的可能,如何可以可以可以可以可以可以可以可以可以可以可以可以可以可以可以可以可以可以可以	
Deployment training for PAC-3 unit to conduct detection, tracking and interception exercise with the maximum capability, which is difficult in Japan. PAC-3部隊をグアム島に展開させて国内では影響困難(周波数、高出力等)な最大性能を発揮しての補足・道尾・迎撃副線	Landing, deployment and transportation training to transport expartiate Japanese nationals using aircrafts, destroyers etc, on the Gram Island. ゲアム島において航空機、護衛艦等を使用し、在外邦人教出を想定した、・・・・・・・・・・・・・・・・・・・・・・・・・・・・・・・・・・・・	Concessed landing by CRRC. Loading to LCAC and landing by LCAC. Dropping by heliborne. Airborn Operation. Airborn Operation. SMEF's & U.S.Navy LCACs and ammunition stora the licopters. ゴムボートによる騒響着入 LCACによる搭載・撮整 ヘリボーンによる経療者 (I.CACによる搭載・撮整 ヘリボーンによる経験者 (I.CACによる経験者	
Required maneuver area o o 所要の強調場 o 所要の強調場	Required airport, port and maneuver area including the coast of the Guam Island Rae Area Rae Rae Rae Rae Rae Rae Rae Rae Rae R	Beach of Guem, beach front Tinian and Pagan 2000~3000m depth on the sea 分子ム、テニア 5000m とく、いなンの指導 depth on land 500~2000m 施長度行き 500~2000m 静上度行き 5000m 静上度行き 5000m の を建設行き 5000m	
RF x2-4 偵察機 U-125 x1-2 飛行点後機 UH x1-2 数難ヘリ C-1 or CX x1-4 中型輸送機 PAC-3 battery x1 PAC-3中隊		Recoiless Rifle 無反動陷 Inian a Machine Gun 機関銃 が	
7 deys x 3	7 days x 3 time/year 7 日 x 3 回/年	1 month x 1 About 600 persons time/year (JGSDF: 300) (USMC: 300) 1月 x 1 回/年 给600名 (内较) 屋直:300名 米港兵隊:300名	
		Remote Island Operation Operation Amplification Amplific	
Ballistic Missile Defense 理道:中4.以有	Noncombat Evacuation Operations 非時間最近	AGSDF kind of Mind of Blateral Blateral Blateral Blateral IMEF Exercise) ※ Main State Blateral IMEF Mind of	

ဟ မ	こなたた際から	1		and the second s			
enough US military Faolities for trainings, JSDF will consider whether JSDF should acquire some of the air facilities listed left as dedicated JSDF facilities in Andersen Air Base with JASDF.	米軍の施設を十分に 使用することができな い場合は、左に掲げた 航空施設の一部を航 空目衝隊と共に目衛隊 専用としてアンダーセ ソ企軍基地に取得する						
accommodation 中artification facility 食垫 office space 导络所 office equipment 等務所設備 storage 倉庫 ammunition storage 學乘庫 maintenance facility 整糖施設	istics 兵址施設 field 潤行場 meay 湖走路 ron 駐機場 rt 港灣施設 rt 港灣施設				aba I		Ed WD 1004
raining for searching and arbacking ubmanines which are deployed in a reining sea area, P-3C will conduct tearch, tracking, and simulate attack raining by using mainly sono-buoy. Warship will conduct search, tracking, and simulate attack training by mainly sing active sonor and Helicopter.	副線海域において、同海域に限期する潜 log 水整を銀中、攻撃方。副線を行う。P-3C 鳴水場に主としてシンプイを使用で登 air 東、道展、移数攻撃副線を実施。整照は「tut 搭載ヘリコブターともに、主としてアク ティブ・・・を使用しての建築、道原、 ab 機数攻撃副線を実施。P-3Cは飛行場が po ら離発着し、整艇は補給・休養のために be 電池を利用。	Training for simulate attack by rader detacting, identifing and targetting fighter in training area. Shoot training toward target on water, in air by using missile or artillery.	関係海域において、攻撃のため進入する 駐園機をフーケーにより採知・課別・補足 し、模擬攻撃副線を実施。 犬上・我行中の標路に対し、ボナイル、砲 を使用した撃艦副線を実施。	Training for defending attack aircraft by chaff or electric attack in anti-ship attack in training area. Target ship conduct rader search training in this condition.	訓練海域を使用した対酷攻撃時、攻撃機 防闘のため、欺備用のチャプの散布、電 千攻撃を変施。目標となる艦艇は、その 環境下で敵機種素を実施する訓練。	Shooting training by missile or gun against surface or air target. Training for keeping surface picture by ELINT aircraft or search radar of reconnaissance aircraft in training area. Presume joint training using US military(UAV) as targets.	訓練海域において、電子情報収集機、索 節機等のレーダー等を使用し、敵の展開 状況、行動内容等サーフェスピクチャー を維持する訓練。 米厚(UAV)をターゲットにた共同訓練 も想定。
All of Surrounding sea t area and Airspace t all of all of a all				,			
Guam Island Tenian Island Surrounding sea area and Airspace of Giuam and Mariana Islands.	が デーアン島 ゲアム、マリアナ 諸島の 訓練を 域、 訓練を 域、 関係を 域、						
DD ×1 鐵箔廠 SS ×1 潜水館 ARC ×1 数設階 P3C or P1 ×3-8 尋束磁		DD ×2 離衛艦 EP-3 ×3 多用機 OP-3 ×2 多用機	·				
About 1050 [Including 200 sircraft persons] sircraft persons] 約1050人(うち紅 空勢200人)		About 490 persons (including 100 aircraft persons)	約490人(うち航 空約100人)				
2 weeks x 4 time/year 2週間 x 4回/ 年		Imonth x 1 time/year 1ヶ月×1回/ 年			,		
Conduct joint training mairty with US Navy 丑として米華 韓三の共同訓 韓			,			41 (0 -)	
Anti- submarine warfare 对游轉監練		Air defense training 妨空戰闘訓	<u> </u>	Electronic warfare 電子戰訓練		Information Surveillance Reconnaissa nce training 情報監視偵 察訓療	
JWSDF 爾斯斯 國際						· ·	

* In TAXON Conflictor to the concept US military facilities for trainings. JSDF will consider whether JSDF should acquire some of the facilities listed left as dedicated JSDF facilities in Andersen Air Base. ***********************************						ŕ			
accommodation 信泊所 dining facility 点型 office space 静務所 office equipment 静務所設備 storage 層庫 ammunition storage 彈藥庫 maintenance facility 樹樹節設 communication 通信施設 airfeld 飛行場 numway 滑走路 apron 駐樓場			No.		257		17-60		ĮŁ.
Air connext training Uncloding one incurrent the training airspace training at the training airspace training at the training airspace training at the training airspace training airspace training airspace with relation to distance, closeness, positional angle, cross angle and turning space with relation to other aircrafts, training will enhance the streeting technique of aircraft by perceiving the situation and adding the judgment ability by taking advantage over either aircraft to occupy position for weapon launch, eliminating the possession of weapon launching position of opponent.	・距離、接近海、位置角、交角及び節回 余裕の問題を地様との関係において、ど ちらかが武器等約の位置に優位に占位 し、対抗相手の武器等射位艦への占位 を排除しては対抗相手の武器等結を無 対とするように状況を認識し、判断する能 力を付加し前空機の凝微技能を向上させ る訓練。	-Training to give proficient skill of formation mobility, by simulating shoot down and performing defensive measures among several aircraft in designated area.	・おらかじめためられた場所において、複数の売む機により模擬撃墜・被撃墜防御を行い、艦隊の機動技術を熟練させる副 額。	Co-operation training by figiter unit, air control and warning unit and so on to intercept fighters, etc. at the airspace surrounding Guem.	ゲアム島周辺の訓練空域において、戦闘機部隊、航空警戒管制部隊等が連携して、戦闘機等を要撃する訓練。	Training to drop 500 pound (MK82) to a target on the ground at Farallon De Medinilla Range.	ファレロン・チ・メナイニン組の影響場に おいて、500ポンド製練器(MK82)をお上しのに対して対下するための凹線。	 Training to drop real bomb and simulated one. 	・実際に爆弾を投下する訓練と模擬投下を実施する訓練。
90,000 sq rmms	, WAS TROM (NO			90,000 sq nms		smn ps 000,06			
Airspace of Guam and Mariana Islands Mariana Islands ガアム、マリアナ普島の訓練空域							5周約蘇聯場	45	
Fighter ×16-18 野國徽AWAGS ×1-2 早期離成徽 是EC ×2-4 早期離成徽				Fighter ×16-18 學國徽Awacs ×1-2 早期審戒管创機EZO ×2-4 早期潛戒機	N へ2 + R + A を	Fighter ×16-18	E2C×2-4 早期省权废	h de garant	
About 100 persons 約700人				www.company.com					
· ·			Name and the Association of the	1	4964				
Air combat 2 weeks x b training times/year training times/year (Under EW 550sorties X environment) を開放映覧訓練 2週間 x 6回 を 550ソーディ x 6				Air defense training (Under EW	environment) 防空戰國訓練	Air to ground firing	数 数 数 数 数 数 数 数 数 数 数 数 数 数 数 数 数 数 数		
Conduct joint training mainly with USAF 車として米母 陣との共同類 練						anni dan ny fisikaga di dalah rama	, , , , , , , , , , , , , , , , , , ,		
kind of Cope North ニープノーエ							•		or o

9/9

Training for a combat aircraft to receive fuel from air tanker in the air at the training airspace surrounding Guam.	ゲアム島周辺の創練空域において、 機等が空中給油機と合流し、上空におい で空中給油機から給油を受けるための 割様。	・Usually, the training is conducted before or after the air defense combat training, etc. ・通常、防空製體塑織等他の訓練の前後に存せて素施。	Training, for a reconnaissance aircraft, to collect information data (visible picture, infrared picture, radio wave information, etc.) necessary for SDF's tactics.	自虧隊の作戰に必要な情報資料(可視面像, 赤外線回像, 戰波情報等)を偵察機により収象する訓練。	· Training over the sea and ground for air reconnaissence training.	· 洋上及び藩上における航空倶弥叫黎。 · It may be conducted during air defense	・防空戦闘訓練の中で実施する場合もあり。	Training related with the search, rescue, leading aircraft, and gathering and transmitting information by rescue aircraft regarding air crew rescue.	教録機による航空機の素員の敦難に係 わる捜索、敷助、航空機の誘導護送及び 惰類の収集、伝達訓線。	・ t may be conducted during air defense combat training.		海面を超低空飛行棒する副様。	Training to make a taking off and landing on a unpaved ranway or field. 不整地から離落陸する訓練。	·
40,000 sq nms			90,000 sq nms					90,000 sq nms			40 000 sg nms			
Surrounding Airspace, Guam, Mariana Islands	ガアム、マリアナ 路魯の門篠空域							,				Mariaha Islands ゲアム、マリアナ 諸島の副縁空域	Andersen AFB アンダーセン空 軍基地	
S KC767 ×1-2 空中給油機 A Fighter ×16-18 乾闥樓 M AWACS ×1-2 早期警疫管約機	7-1-1-1		RF ×2-4 侦察機 AWACS ×1-2 早期警戒管制提 E2C ×2-4 早期警戒機	·				D-125 ×1-2 飛行点後億 UH ×1-2 総鑑ヘリ AWACS ×1-2 早場電液管制機 FPC ×P-4 巨钼等車機	t 4 C		C-1, C-130, C-X ×2-3 輸送機	AWACS X 1-2 中效量 Nr B qui ya	黎招霉 8-2× ×5-3300-10-1-0-1-0-1-0-1-0-1-0-1-0-1-0-1-0	

	A 404	长	数	way 型
紫扁果	SSSan Co	anosa 類[編纂]	al filon 所保豐縣	off ar g on e d ran ld
if to Air ineling 空中格	1 6 54	Air t	Faction Vevigat 東新	Taking Landin unpave and fie 空機
74 Air	145			

本リストは、EISのための資料であり、将来にわたり自衛隊が施設の建設や訓練の確実な履行を約束するものではない。 * As for details of the plan for utilization of Guam, we recognize them as changeable depending on situations in the future. グアムの利用方法の詳細ついては、特来の情勢の変化等により、その都度変わるものと認識している。


* This list is prepared for EIS and does not commit construction of facilities and/or trainings by JSDF in the future.

* JSDF intends conducting the JSDF's trainings by utilizing US facilities. 我々は米軍の施設を使って自衛隊の訓練を行いたいと考えている。

* As for JSDF's exclusive facilities, we will decide whether to construct or not, considering situation of US facilities construction and use in the future. 自衛隊専用施設は、今後の米軍施設の建設状況、利用状況等を考慮しつつ、実際の建設の判断を行う。



Appendix C - To Mr. David Manning; From Captain P.S. Lynch (July 24, 2009)





NAVAL FACILITIES ENGINEERING COMMAND MARIANAS PSC 455, BOX 195 FPO AP 96540-2937

> 1050 Ser 00/151 July 24, 2009

Mr. David Manning Gershman, Brickner & Bratton, Inc. 5528 Saddlewood Lane Brentwood, TN 37027

Mr. Manning:

SUBJ: LETTER OF INTENT, GUAM SOLID WASTE FACILITY

It was a pleasure to meet you earlier this week. I appreciate the background you provided on the landfill project and the information you provided regarding the way ahead. I also appreciate your patience as we close out this issue regarding the Department of Defense's Letter of Intent regarding our desire to become a customer of the landfill you are building on Guam.

As I mentioned briefly in the telephone message, request your continued support as we finalize the previously referenced Letter of Intent (LOI). Enclosed are the original and three (3) certified copies of the singed LOI. I ask that you initial all the line-outs on all four (4) documents as Admiral Biesel, Governor Camacho and I have done. Then return the original and two (2) of the copies to me, and retain one of the certified copies for your records. I will then return one of the copies to Admiral Biesel's Staff, retain one of the copies for my files and return the original to the Governor's Office.

Thank you for your assistance and I look forward to working with you and your firm over my tour in Guam.

Sincerely,

Captain, CEC, U. S. Navy Commanding Officer

LETTER OF INTENT

This Letter of Intent is dated this 17th day of July, 2009, and is made by and between the COMMANDER NAVY REGION MARIANAS (COMNAVREG), NAVAL FACILITIES ENGINEERING COMMAND MARIANAS (NAVFAC), the JOINT GUAM PROGRAM OFFICE (JGPO), GERSHMAN, BRICKNER & BRATTON, INC. FOR THE DISTRICT COURT OF GUAM, TERRITORY OF GUAM (Receiver) and the GOVERNMENT OF GUAM (GOVGUAM).

DI 811 8

Mn 5th

RECITALS

WHEREAS, on March 17, 2008 Gershman, Brickner & Bratton, Inc. of Fairfax, Virginia was named Receiver by the federal District Court of Guam to achieve compliance with the Consent Decree entered February 11, 2004 between GovGuam and the United States; and

WHEREAS, compliance with the Consent Decree will require among other things the construction of a new municipal solid waste landfill unit (MSWLF) compliant with all applicable environmental standards, the closure, post-closure monitoring and post-closure care of the existing Ordot Dump; programs, facilities, and equipment to assure proper diversion and management of Household Hazardous Waste (HHW),recyclable materials, compostable materials and other solid waste subject to waste reduction and waste recycling that can be diverted from disposal in the future MSWLF; and

WHEREAS, the Department of Defense has a continuing requirement to ensure proper solid waste management and reduce solid waste disposal volumes and cost through appropriate waste reduction and recycling strategies for existing DoD installations on Guam, and will have increased solid waste management and waste reduction requirements associated with future DoD growth on Guam, including the relocation of U.S. Marine Corps forces from Okinawa; and

WHEREAS, the Commander, Navy Region Marianas (COMNAVREG) will be responsible for installation management functions for Navy and Air Force installations on Guam upon the completion of associated realignment efforts; and

WHEREAS, the Naval Facilities Engineering Command, Marianas (NAVFAC), as the execution agent for COMNAVREG, currently provides solid waste management services, waste reduction, and recycling programs for the Navy on Guam, and will similarly assume such responsibilities for Anderson Air Force Base under current DoD plans for realignment of shore installation management services in a joint region; and

WHEREAS, the Joint Guam Program Office (JGPO) has responsibility for the facilitation, management, and execution of requirements associated with the rebasing of Marine Corps Assets from Okinawa to Guam and the implementation of realignment efforts to establish a Joint Base on Guam, and

WHEREAS, the existing Integrated Solid Waste Management Plan for Guam, developed by Guam Environmental Protection Agency and accepted by the Guam Legislature, and current Federal and Department of Defense regulations and policies each

set forth similar goals and programs for the management of solid waste and recyclables; and

WHEREAS, COMNAVREG, NAVFAC, and JGPO desire to cooperate with the Receiver and GovGuam to achieve a solid waste management system for Guam that will meet all applicable environmental standards, and will be mutually beneficial with DoD interests, and cost-effective.

300 (H) 9

NOW THEREFORE, in furtherance of the above recitals, **COMNAVREG**, **NAVFAC**, **JGPO**, **the Receiver and GovGuam** agree to the following Letter of Intent concerning DoD involvement in Guam's future solid waste management system presently being developed pursuant to the Consent Decree.

JM 9

- 1. Definitions: The following definitions are applicable to this Letter of Intent:
 - a. Closure actions taken by the owner or operator of a solid waste site or facility to cease operations and to ensure that all such facilities are closed in conformance with applicable regulations at the time for such closures and to prepare the site for the post-closure period.
 - b. Commercial solid waste all types of solid waste generated by stores, offices, restaurants, warehouses, multiple dwellings of five or more units, hotels, motels, bunkhouses, ranger stations, crew quarters, camp grounds, picnic areas, and day use recreation areas and other non-manufacturing activities, excluding residential an industrial wastes.
 - c. Construction and Demolition waste the waste of building materials, packaging, and rubble resulting from construction, remodeling, repair and demolition operations on pavement, houses, buildings, and other structures.
 - d. Disposal the discharge, deposit, injection, dumping, spilling, leaking, or placing of any solid waste or hazardous waste into or on any land or water so that such solid waste or hazardous waste or any constituents thereof may enter the environment or be emitted into the air or discharged into any waters, including ground water.
 - e. Household Hazardous Waste (HHW) household waste products which exhibit characteristics for reactivity, ignitability, corrosivity, toxicity, and persistence similar to hazardous waste. Examples include, but are not limited to drain cleaners, latex and oil paint, motor oil, antifreeze, fuel, poisons, pesticides, herbicides and rodenticides, fluorescent lamps, lamp ballasts, smoke detectors, medical waste, some types of cleaning chemicals, and consumer electronics (such as televisions, computers, and cell phones).
 - f. Household Waste any solid waste (including garbage, trash, and sanitary waste in septic tanks) derived from households (of single and multiple residences of up to four units.

- g. Industrial solid waste solid waste generated by manufacturing or industrial processes that is not a hazardous waste regulated under subtitle C of the Resource Conservation and Recovery Act (RCRA) or Guam's Hazardous Waste Management regulations.
- h. Material resource recovery facility a facility where recyclable materials such as scrap metal, aluminum, newspaper, and paper are accepted for recycling.
- i. Municipal Solid Waste Landfill (MSWLF) unit a discrete area of land or an excavation that receives household waste, and that is not a land application unit, surface impoundment, injection well, or waste pile, as those terms are defined in 40 CFR 257.2. A Municipal Solid Waste landfill may also receive other types of RCRA Subtitle D wastes, such as commercial solid waste, nonhazardous sludge, small quantity generator waste and industrial solid waste.
- j. Post-Closure requirements placed upon disposal sites after closure to ensure their environmental safety for at least a 30 year period or until the site becomes stabilized (i.e. little or no settlement, gas production or leachate generation)
- k. Recoverable resources materials that still have useful physical, chemical or biological properties after serving their original purpose and can, therefore be reused or recycled for the same or other purposes.
- 1. Recovery the process of obtaining materials or energy resources from solid waste
- m. Recycled material a material that is used in the place of a primary, raw, or virgin material in manufacturing a product
- n. Recycling the process by which recovered materials are transformed into new products.
- o. Solid waste any garbage, or refuse, sludge from a wastewater treatment plant, water supply treatment plant, or air pollution control facility and other discarded material, including solid, liquid, semi-solid, or contained gaseous material resulting from industrial, commercial, mining, and agricultural operations, and from community activities, but does not include solid or dissolved materials in domestic sewage, or solid or dissolved material in irrigation return flows or industrial discharges that are point sources subject to permit under 33 US.C. 1342, or source, special nuclear, or by-product materials as defined by the Atomic Energy Act of 1954, as amended (68 Stat. 923)
- p. Solid waste management the systematic administration of activities which provide for the collection, source separation, storage, transportation, transfer, processing, treatment, and disposal of solid wastes, including the recovery and recycling of materials from solid waste, the recovery of energy resources from such wastes or the conversion of the energy in such wastes to more useful forms or combinations thereof.
- q. Tipping Fees Fees charged to dispose of or deposit solid waste in a municipal solid waste landfill unit or transfer station.

- r. Transfer station any intermediate waste facility in which solid waste collected from any source is temporarily deposited and stored while awaiting transportation to another solid waste management facility.
- s. Waste reduction reducing the amount or type of waste generated.
- 2. COMNAVREG, NAVFAC, and JGPO hereby state their intent to pursue appropriate contractual arrangements consistent with federal laws with the future solid waste agency, authority, or organization, to be authorized by the Receiver, in consultation with GovGuam,, for solid waste management of DoD generated household waste, household hazardous waste, commercial solid waste, and industrial solid waste subject to the following terms and conditions:
 - a. The development and execution of a time schedule for both the new MSWLF currently being developed by the Receiver pursuant to the Consent Decree and a solid waste management program that meets existing and future DoD military requirements
 - b. The establishment of a long-term regulatory and institutional management structure that ensures the financial viability of an integrated solid waste management program and new MSWLF, operated in accordance with applicable regulations and requirements.
 - c. Permitting and construction of a new MSWLF unit fully compliant with all terms and conditions of the Consent Decree and applicable environmental laws and regulations.
 - d. Agreement on appropriate and reasonable tipping fees and other charges covering solid waste management of DoD generated household waste, household hazardous waste, commercial solid waste, and industrial solid waste.
 - e. Development of appropriate waste reduction, resource recovery, and recycling plans for Guam and DoD generated household waste, household hazardous waste, commercial solid waste, and industrial solid waste.
 - f. Development of appropriate plans for disposal of construction and demolition waste generated by DoD activities. The parties, in consultation with GovGuam, may explore alternate uses or disposal options for some construction debris and demolition wastes.
- 3. It is the intent of the parties that tipping fees and other charges covering solid waste management of DoD generated household waste, household hazardous waste, commercial solid waste, and industrial solid waste will be subject to periodic adjustment as agreed by the parties and subject to review and approval by appropriate regulatory authorities such as the Guam Public Utilities Commission.

- 4. It is the intent of the parties that tipping fees and other charges covering disposal of DoD generated household waste, household hazardous waste, commercial solid waste, and industrial solid waste into the to be constructed new MSWLF unit on Guam and associated solid waste management costs associated with waste reduction, resource recovery, and recycling efforts shall be based on a per ton rate covering:
 - a. Costs to plan, procure, finance, build, expand, operate, and maintain the new MSWLF and associated facilities on Guam to handle solid waste management of household waste, household hazardous waste, commercial solid waste, and industrial solid waste generated by the residents, businesses, and institutions of Guam and that generated by DoD over a period of at least 20 years from the date of initial operation, which is currently projected to be [TBD ~2011]
 - b. Costs for closure, post-closure monitoring, and post closure care efforts for the to be constructed new MSWLF, including certain financial reserves as may be necessary and required.
 - c. Costs to plan, procure, finance, build, operate, and maintain new material resource recovery facilities for the management of HHW generated by the residents, businesses, and institutions of Guam and that generated by DoD. Charges for use of such facilities shall be net of revenues, if any, gained from the sale of recoverable resources, to the extent DoD contractually agrees to use such new HHW material resource recovery facilities.
 - d. Costs to plan, procure, finance, build, operate, maintain, and manage any new material resource recovery facilities and equipment associated with waste reduction, resource recovery and recycling of solid waste other than HHW generated by the residents, businesses, and institutions of Guam and that generated by DoD. Charges for use of such facilities shall be net of revenues gained from the sale of recoverable resources, to the extent DoD contractually agrees to use such new material resource recovery facilities.
 - e. Costs associated with periodic updates of the Integrated Solid Waste Management Plan for Guam that account for solid waste generated by the residents, businesses, and institutions of Guam and DoD.
- 5. It is the intent of the parties that tipping fees and other charges covering disposal of DoD generated household waste, household hazardous waste, commercial solid waste, and industrial solid waste into the to be constructed new MSWLF unit and solid waste management costs associated with waste reduction, resource recovery, and recycling efforts shall include costs and programs only to the extent that DoD contractually agrees to use the programs and facilities giving rise to such costs.


- 6. It is the intent of the parties to cooperate in development of an island-wide program to dispose of HHW generated by the residents, businesses, and institutions of Guam and that generated by DoD. It is further the intent of the parties that costs for operation of programs HHW management, facilities, and equipment will be shared by the parties in proportion to contractual arrangements which shall be based on anticipated DoD quantities of HHW collected, processed and sold or disposed through such a joint program.
- 7. It is the intent of the parties to cooperate in development of an island-wide program for waste reduction, resource recovery and recycling of solid waste other than HHW generated by the residents, businesses, and institutions of Guam and by DoD. It is further the intent of the parties that costs for operating new material resource recovery facilities and equipment will be shared by the parties in proportion to contractual arrangements which shall be based on anticipated DoD quantities of solid waste, or recyclable materials, as applicable, other than HHW collected, processed and sold through such a joint program.
- 8. It is the intent of the parties that existing DoD waste reduction, resource recovery, and recycling efforts will continue, to the extent desired by DoD and that DoD shall maintain control over existing DoD materials resource recovery facilities and the revenues generated from the waste reduction, resource recovery and recycling of DoD generated solid waste. It is further the intent of the parties that DoD shall maintain control over disposal of construction and demolition waste generated by DoD activities and associated MSWLF units currently operated by DoD. The parties may explore alternate uses or disposal options for some construction debris and demolition waste.
- 9. It is the intent of the parties that DoD will bear the cost of collecting household waste, household hazardous waste, commercial solid waste, and industrial solid waste generated by DoD on its installations on Guam and that charges agreed to be paid by DoD shall not include costs of collecting other household waste, household hazardous waste, commercial solid waste, and industrial solid waste generated by the residents, businesses, and institutions of Guam on areas other than DoD installations on Guam.
- 10. It is the intent of the parties to reduce truck traffic into the to be constructed new MSWLF and the associated effects by using a properly permitted and located transfer station or stations.
- 11. It is the intent of the parties that all vehicles used for transporting household waste, household hazardous waste, commercial solid waste, and industrial solid waste either directly to or from transfer stations to the to be constructed new MSWLF shall use routes designated for such traffic in accordance with a routing plan to be developed in consultation with the Director of Public Works of the Government of Guam.

- 12. It is the intent of the parties that the to be constructed new MSWLF on Guam be operated in an efficient, cost-effective manner employing best practices to protect the environment and maximize its useful life.
- 13. It is the intent of the parties to plan and work cooperatively in joint solid waste management and recycling projects and programs as may be in their mutual interest.
- 14. It is the intent of the parties that this Letter of Intent may be amended, subject to the mutual written agreement of the parties.
- 15. It is the intent and understanding of the parties that no federal funds are obligated by this Letter of Intent. Furthermore, no provision of this Letter of Intent shall be interpreted to require obligation of funds by the Navy in violation of the Anti-Deficiency Act, 31 USC Sections 1301, 1341, 1342, and 1517.
- 16. It is the intent and understanding of the parties that this Letter of Intent may be terminated by any party upon providing 30-days written notice. The parties acknowledge such an action would be undertaken with all due consideration to potential adverse impacts on successful development of the critically required new MSWLF.

SO UNDERSTOOD AND AGREED by the parties hereto. Any reference to the date of this Letter of Intent shall be to the date as first stated at the beginning of this Letter of Intent.

	D. Biesel COMNAVREG Date: 7/21/09	RECEIVER Date: 7/17/09
	NAVEAC Junes	FELIX P. CAMACHO Governor of Guam
	Date: 22 July 2009	Date: 17 July 2009
)A) 073	JGPO	
M DB	Date:	

Appendix C – To Mayor Gumataotao; From Captain Galbreaith (March 3, 2010)



U.S. NAVAL BASE GUAM PSC 455 BOX 152 FPO AP 96540-1000

> IN REPLY REFER TO: 11017 Ser N00/188 3 Mar 10

The Honorable Vicente D. Gumataotao Mayor of Piti P.O. Box 786 Hagatna, GU 96932

Dear Mayor Gumataotao,

Thank you for your letter to the Joint Guam Program Office and Naval Facilities Engineering Command Pacific of January 28, 2010 inquiring into the possibility of transferring the property located at the intersection of Marine Corps Drive and Cabras Highway in Piti. As the property concerned is Naval Base Guam property, it is appropriate that I respond.

As you are aware, the United Seamen's Service occupies most of the facilities at the site. Naval Base Guam has a standing agreement to support the United Seamen's Service, which is a non-profit service organization that serves the U.S. Merchant Marine (and by agreement, USN Sailors in Guam). Navy support for the United Seamen's Service is authorized by Title 10 U.S. Code § 2604. As a non-profit organization with such an agreement, it is federally supported but not federally funded.

In your letter, you proposed that the United Seamen's Service facility could be located elsewhere in Guam on other military property. However, the United Seamen's Service on Guam does not have the funds to build another facility and no other site could serve the Merchant Marine nearly as well as this one near the Port of Guam.

For your information, I have recently committed resources to improve this property by restoring the seawall to prevent erosion, remove unsafe metal roof pavilions and to replace them with newer picnic areas.

If you have any questions please do not hesitate to contact me at (671) 339-4274 or scott.galbreaith@fe.navy.mil.

Sincerely,

S. M. GALBREAITH

Captain, U.S. Navy

M. Guerrenth

Commanding Officer

cc:

Commander, Joint Region Marianas


Commander, Naval Facilities Engineering Command Pacific

Joint Guam Program Office Forward

Commander, Naval Facilities Engineering Command Marianas



Appendix C - To Mr. Brian Turner NTHP; From Mr. David Bice JGPO (January 22, 2010)





OFFICE OF THE ASSISTANT SECRETARY (INSTALLATIONS AND ENVIRONMENT) 1000 NAVY PENTAGON WASHINGTON, D.C. 20350-1000

22 January 2010

Brian Turner Regional Attorney Western Office National Trust for Historic Preservation 5 Third Street San Francisco, CA 94103

Dear Mr. Turner:

Thank you for your letter of December 23, 2009, requesting participation in the review process under the National Historic Preservation Act (NHPA) regarding impacts to historical resources associated with the Guam and Commonwealth of the Northern Marianas Islands (CNMI) military realignment, raising concerns associated with impacts of training ranges in the Route 15 area upon the Pagat Site complex.

Since 2007 Navy officials have been working closely with the Guam and CNMI State Historic Preservation Officer (SHPO), the National Park Service (NPS), and the Advisory Council on Historic Preservation (ACHP) to develop an appropriate Programmatic Agreement (PA) covering NHPA Section 106 consultation requirements associated with the Guam and CNMI military realignment. We have also conducted public meetings on Guam and CNMI in January and September 2009 to seek input on the PA and other matters related to DoD's NHPA obligations. Likewise, we recently completed public hearings on the Draft Environmental Impact Statement (DEIS), in which cultural resource matters were extensively discussed.

The schedules for the EIS and its associated Record of Decision (ROD), as well as the PA, are driven by tight timelines. To meet the planned schedule for the ROD, set for August 2010, we are required to initiate the PA signature process by March 1, 2010. With the active and involved role the Guam and CNMI SHPOs and ACHP are playing in development of the PA, and the extensive public input we have received to date on the PA and cultural resource issues, we are confident that a fully protective PA addressing all relevant concerns is being developed.

While the timeline for advancing the PA is tight, we greatly value the expertise and input that NTHP can provide on the relevant issues. Therefore, we extend an offer to you to participate in further discussions on the PA in a "consulting party" status under 36 C.F.R. 800.3(f)(3). We look forward to your participation.

Relative to impacts on the Pagat Site, DoD acknowledges the importance of the site. We are confident that should DoD secure the lands and conduct range operations, which would occur in the plateau above the site, there will be no impacts to the site. DoD also acknowledges that maintaining access to the site is important to protecting its cultural and historic legacy. Although plans concerning possible access to the site have not been developed, it is not the intent of DoD to totally restrict access should the property be acquired for use as a firing range. DoD looks forward to working with stakeholders in developing a plan for access that balances operational needs, public safety concerns, and the continuing public use and enjoyment of the site.

My point of contact on this matter is Ms. Valerie Curtis, NAVFAC Pacific archaeologist. She can be reached by e-mail at valerie.n.curtis@navy.mil, or by phone at (808) 472-1392. Again, we look forward to working with you on this important matter.

Sincerely,


David F. Bice

Executive Director

Joint Guam Program Office

Ce: ACHP, Louis Brodnitz

Appendix C - To Lt. Douglas Miller Fourteenth Coast Guard District; From Richelle M. Takara, P.E. USDOT FHWA (May 11, 2010)





Hawaii Federal-Aid Division

May 11, 2010

300 Ala Moana Blvd., Rm 3-306 Box 50206

Honolulu, HI 96850 Phone: (808) 541-2700 Fax: (808) 541-2704

http://www.fhwa.dot.gov/hidiv

In Reply Refer To: HDA-HI

Lt. Douglas J. Miller Fourteenth Coast Guard District 300 Ala Moana Blvd., Room 9-204 Honolulu, HI 96850-4982

Dear Lt. Miller:

As a related action to the Guam and CNMI Military Relocation project, the Guam Department of Public Works (DPW) will be replacing five (5) bridges and replacing box culverts at three (3) locations on the island of Guam. These eight projects are part of the Guam Road Network (GRN), the off-base roadway network that is needed to provide mission-critical transportation infrastructure for the planned military buildup as well as to accommodate the ongoing growth on the island. The project would be funded through the Defense Access Road (DAR) Program and annual allocations through the U.S. Department of Transportation (USDOT) Federal Highway Administration and/or other DoD/FHWA special funding allotments. A Draft EIS/OEIS for the Guam and CNMI Military Relocation was released in November 2009; the environmental documentation for the GRN bridge replacements is included in the evaluations of off base roadways in Volumes 2 and 6 of the Draft EIS/OEIS.

In accordance with the USCG/FHWA Memorandum of Understanding on Implementing the National Environmental Policy Act (NEPA), N 6640.22 (July 17, 1981), the FHWA would like to initiate coordination with your agency for the eight highway structures that cross navigable waters of the United States to determine if a U.S. Coast Guard permit is required for the subject projects.

A summary of physical characteristics of the eight bridges is provided on Table 1. The enclosure depicts the location of each bridge and provides photographs of each bridge.

Table 1. GRN Bridge and Culvert Replacements

No.	GRN#	Bridge Replacement	Culvert Replacement	Route	Crossing	Municipality	Stream Channel Width (ft)
1	3	Agana Bridge #1		1	Agana River	Hagåtña	39.3
2		Atantano Bridge		1	Atantano River	Piţi	42.7
3			Aguada Bridge	1	Aguada River	Piti	41.3
4	0.5		Asan Bridge # 1	1	Asan River	Asan	77.3
5	35		Asan Bridge # 2	1	Asan River	Asan	72.1
6		Fonte Bridge		1	Fonte River	Asan	76.5
7		Laguas Bridge		1	Laguas River	Piti	41.2
8		Sasa Bridge	Sasa River	1	Sasa River	Piti	40.3



Replacement of the bridges would be essential to the construction and operational activities associated with the planned military buildup. An analysis of existing bridges on Guam found that Agana Bridge #1 and Asan Bridge #1 has a insufficient rating factor and would not be able to support the proposed loadings associated with the hauling of construction materials and equipment. For this reason, replacement of this bridge would be required. Six other bridges (Fonte, Asan #1, Asan #2, Sasa, Aguada and Atantano) have rating factors below the appropriate load-bearing capacities for many of the military vehicles and require replacement. Laquas Bridge can support the military vehicles with certain restrictions and may require replacement.

Table 2 provides structural information on the existing bridges.

Table 2. Existing Structural Data for Bridges on Guam

Route	Structure	Year Built	Type of Structure	Deck Width (ft)	Structure Length (ft)	Rating Factors*
1	Agana Bridge #1	1945	Frame	87.0	41.7	0.32
1	Atantano Bridge	1970	Tee Beam	80.6	45.7	0.68
1	Aguada Bridge	1987	Culvert	80.5	26.6	0.48
1	Asan Bridge #1	1983	Culvert	68.0	47.5	0.32
1	Asan Bridge #2	1985	Culvert	105.6	30.0	0.67
1	Fonte Bridge	1982	Frame	100.0	78.0	0.69
1	Laguas Bridge	1985	Girder	80.8	46.0	0.81
1	Sasa Bridge	1985	Girder	82.3	46.0	0.62

Notes: * Rating Factors based on 2009 Guam Department of Public Works/Federal Highway Administration bridge inspection reports. Rating Factors shown are lowest from all the military vehicles.

None of the eight bridges have boat ramps nor do their vertical clearances accommodate most boat traffic with the exception of some shallow-draft vessels and kayaks. No commercial activities are known to occur upstream of these bridges. There have been no recent modifications to any of these bridges.

As shown in Table 3, construction activities associated with the eight bridge and culvert replacements would temporarily remove a total area of approximately 1.22 acres (0.5 hectares) of riverine aquatic habitats. Indirect impacts to downstream aquatic habitats would be minimized through individual best management practices (BMPs) cooperatively developed by the FHWA and Guam EPA. Based on the temporary nature of the impact, possible improved hydraulic conveyance that would result from bridge and culvert replacements, and the implementation of BMPs, impacts would be less than significant.

Impact to Potential Waters of the U.S. (acres) Potential Direct Impacts to Aquatic Habitats¹ GRN Structure Wetlands Streams Square Feet Acres Agana Bridge #1 5,777.1 0.13 0.13 0 Atantano Bridge 5,286.6 0.12 0 0.12 0.09 Aquada Bridge 3.920.4 0.09 0 Asan Bridge #1 7.840.8 0.18 0.18 0 Asan Bridge #2 6969.6 0.16 0.16 0 35 Fonte Bridge 11,920.0 0.27 0.27 0 Laguas Bridge 5,801.0 0.13 0.13 0 Sasa Bridge 6.062.0 0.14 0 0.14 53.577.5 Total 1.22 1.22

Table 3. Estimated Direct Impacts to Potential Waters of the U.S.

Bridge and culvert replacement would not require removal of any wetlands. The Agana River, Atantano River, Laguas River, Sasa River, and Fonte Rivers are considered perennial and have a direct nexus with waters considered navigable under the CWA. Therefore, the channels of these rivers bounded by observed ordinary high water marks along each channel's stream bank are jurisdictional under the CWA (Waters of the U.S.). As shown in Table 3, construction activities associated with the five bridge

replacements and three bridge box culvert replacements would temporarily affect a total area of 1.22 acres of potential Waters of the U.S.

The proposed replacement of bridges and culverts would maintain the current primary function of conveying vehicle traffic over each of the riverways. Each bridge would remain open for vehicle traffic during construction of the new span and during the replacement of the existing bridge. No change in the alignment of the Route 1 approaches would be required. Table 4 provides structural information on the proposed bridges and culvert to be replaced.

Table 4. Structural Elements of Proposed GRN Bridges and Culvert Replacements

Route	Structure	No. of Spans	Span Length (ft)	Bottom Beam Elevation (ft above MSL)	Thalwag Elevation (ft)
1	Agana Bridge #1	3	33	+8.5	-1.1
1	Atantano Bridge	2	35	+10.8	0.0
1	Aguada Bridge	1	45	+11.4	-0.4
1	Asan Bridge #1	1	70	+10.7	+0.6
1	Asan Bridge #2	1	50	+11.0	+2.1
1	Fonte Bridge	2	50	+10.3	+2.9
1	Laguas Bridge	1	60	+10.0	+2.7
1	Sasa Bridge	1	60	+10.0	-1.0

Note: Data provided is based on conceptual designs and subject to change as the design advances. Elevations based on 2009 Guam Department of Public Works/Federal Highway Administration bridge inspection reports.

The FHWA and Guam DPW conclude that the bridge and culverts would not be designed to accommodate the passage of regular boat traffic upstream of any of these bridges, which is consistent with the present conditions.

Based on our preliminary evaluation, the FHWA has determined that U.S. Coast Guard bridge construction permits are not required for any of the eight structures. Our determination is issued pursuant to 23 U.S.C. 144(h)¹. None of the waterways beneath these eight structures is used for interstate or foreign commerce nor is it expected to be used for such activity in the future. Furthermore, none of these waterways are tidal, or if tidal, are anticipated to be used only for recreational boating, fishing and other small vessels less than 21 feet in length. We are requesting your review and concurrence with our determination.

Should you have any questions, please contact me at (808) 541-2311.

Sincerely yours,

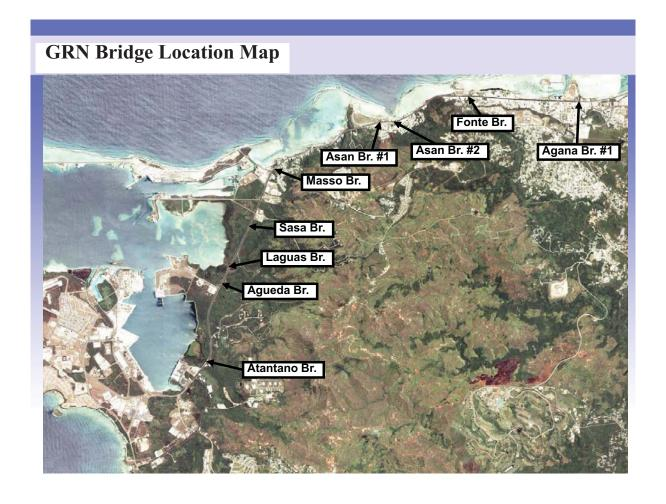
Richelle M. Takara, P.E. Transportation Engineer

whille Mahara

Enclosure

cc: Andrew Leon Guerrero, DPW (via email) Joaquin Blaz, DPW (via email) Robin Shishido, Parsons (via email)

¹ Notwithstanding any other provision of law, the General Bridge Act of 1946 (33 U.S.C. 525-533) shall apply to bridges authorized to be replaced, in whole or in part, by this section, except that subsection (b) of section 502 of such Act of 1946 and section 9 of the Act of March 3, 1899 (30 Stat. 1151) shall not apply to any bridge constructed, reconstructed, rehabilitated, or replaced with assistance under this title, if such bridge is over waters (1) which are not used and are not susceptible to use in their natural condition or by reasonable improvement as a means to transport interstate or foreign commerce, and (2) which are (a) not tidal, or (b) if tidal, used only by recreational boating, fishing, and other small vessels less than 21 feet in length.






















































Appendix C – To Richelle M. Takara, P.E. USDOT FHWA; From Lt. Douglas Miller Fourteenth Coast Guard District (June 14, 2010)





Commander Fourteenth Coast Guard District

300 Ala Moana Bivd, Honolulu, HI 96850-4982 Staff Symbol:dpw Phone: (808)535-3412 Fax: (808)535-3414 Email:

16211 June 14, 2010

Mrs. Richelle M. Takara, P.E. Transportation Engineer FHWA – Hawaii Federal – Aid Division 300 Ala Moana BLVD, Rm 3-306 Box 50206 Honolulu, HI 96850

Re: HDA-HI

Dear Mrs. Takara:

This is in response to your letter dated May 11, 2010 invoking 23 U.S.C. Section 144 (h) for the referenced bridge projects. Based upon information you have provided, we concur with your determination.

Although these projects will not require a bridge permit other areas of Coast Guard jurisdiction apply. The following stipulations must be met:

- a. Any changes or modification to the proposed plan must be reviewed by this office.
- b. Any spillage of oil or oil based products during construction must be promptly reported to the Coast Guard by calling 1-800-424-8802.

If you have any further questions feel free to contact this office at the number above.

Sincerely,

D. J. Miller

Lieutenant, U. S. Coast Guard

Assistant Chief, Waterways Management Branch.

By Direction

Copy:

Sector Guam

